Welcome to Morris Creek



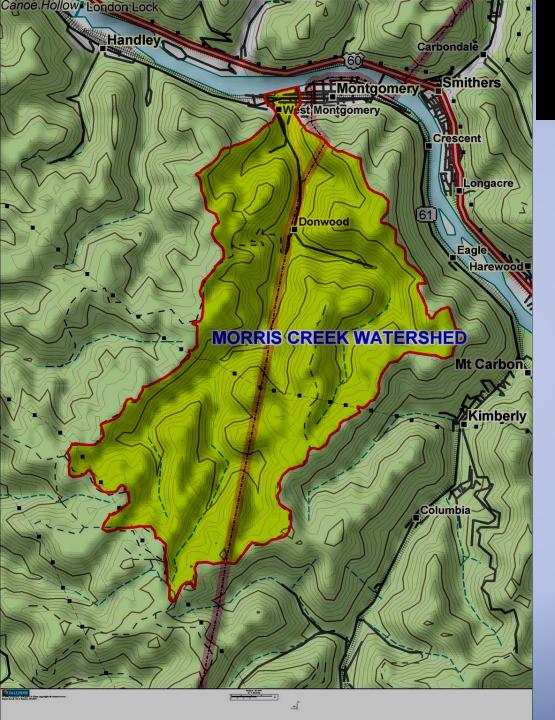
Providing opportunities to discover the complex relationships between Energy, the Environment and Community Sustainability.





Morris Creek Watershed Association





MCWA Data

Total Length:

5.1 miles

Total Area:

7.53 sq. miles

4,819 acres

• Elv. at Source:

1,800 feet

Elv. at Mouth:


640 feet

Avg. Drop:

228 ft./mi.

Legacy of Unregulated Mining

Carrier Hollow Creek joining





(AMD) Acid Mine Drainage



The Energy Tour











Hydro Generator



Solar Power in Use




AMD to Concrete



Nelson Tank





Understanding all of the issues

Stonefly

The Ladies



We Can Hug a Tree and Not Freeze to Death in the Dark...

Environmental Challenges

Working Together for Restoration



The Next Generation Needs our help

